# JOHN HEFFERNAN

**FARM** 













REAL ESTATE & Land Company

AUCTION DATE/TIME
November 2, 2023
6:00pm
Hardin County
Fairgrounds



## BIDDER PACKET

"THE LAND GUYS"

**CONTACT:** Devin Dye 419-303-5891 Matt Bowers 567-204-7462

### **TERMS & CONDITIONS**

**Sales Method:** The property will be offered in 1 tract. Bidders will be able to increase their bids until the auctioneer announces the tract is sold.

**Down Payment:** 10% down payment on the day of the auction. The down payment must be by personal check, business check, or cashier's check.

**Financing:** Bidders' must have their financing arranged prior to the auction. No bids are conditional upon financing.

**Absentee and phone bids:** ALL absentee and phone bidders must register with Dye Real Estate and Land Company prior to the auction. Anyone bidding on behalf of an absentee bidder will be equally responsible for the bid and required to enter into a contract to purchase at the end of the auction.

**Auction Dispute:** If any dispute arises between or among bidders, the decision of the Auctioneer shall be final and absolute.

**Online Bidders:** All online bidders must be registered prior to the day of the auction.

**TECHNOLOGY DISCLAIMER:** Dye Real Estate and Land Co., L.L.C., its affiliates, partners and vendors, make no warranty or guarantee that the online bidding system will function as designed on the day of sale. Technical problems can and sometimes do occur. If a technical problem occurs and you are not able to place your bid during the live auction, Dye Real Estate and Land Co., L.L.C., its affiliates, partners and vendors will not be held liable or responsible for any claim of loss, whether actual or potential, as a result of the technical failure. I acknowledge that I am accepting this offer to place bids during a live outcry auction over the Internet in lieu of actually attending the auction as a personal convenience to me.

**Property Inspection:** Potential purchasers are responsible for conducting their own inspection of the property and any due diligence, inquiries, and inspections will be conducted at their own risk. Seller and real estate company disclaims any and all responsibility for the bidder's safety during any physical inspection of the property.

Acceptance of Bids: Any and all successful bidders will be required to enter into a purchase agreement with the seller immediately following the sale, seller may be signing the contract(s) electronically. All final bids are subject to the seller's confirmation. This offer will remain irrevocable and available to the seller for 5 business days after delivery of this offer to the sellers, its counsel, or Agent.

**Evidence of title:** Dye Real Estate and Land Company will provide a preliminary title opinion, certificate, or report to be made available to prospective bidders for review prior to bidding. The certificate is given for the protection of Dye Real Estate and Land Company only. No other person or entity may rely on the opinion expressed herein; nor is any liability assumed by the certification except to. **If any buyer elects to purchase title insurance, the cost thereof will be at buyer's sole expense.** Seller will convey title free and clear of liens, but otherwise subject to all easements and matters of record. All tracts are being sold "AS IS".

**Deed:** Seller to provide a General Warranty Deed.

**Closing:** The balance of the purchase price is due at closing, which will take place within 45 days after the auction. In the event the Buyer fails to close and pay their balance when due, Seller reserves all rights allowed by law, including a suit for damages, specific performance or cancellation of the sale with the Seller to retain the earnest money deposit. Any action taken after default shall be solely at the Seller's option with all costs incurred by Seller being paid by the Buyer.

**Possession:** Possession of the tillable land will be given after harvest of the 2023 crop or at closing whichever is later. Possession of the house and buildings will be given at closing.

**Real Estate Taxes:** All taxes and assessments shall be prorated to the day of closing. In prorating taxes and assessments, the most current available tax information shall be used. The Property is currently in CAUV. If the purchaser removes the property from CAUV purchaser will be responsible for paying any CAUV tax recoupment. New taxes may be established due to the creation of new parcels.

**Tract Map and Acreage:** All dimensions, proposed boundaries, and tract acreages are approximate and are based on aerial photos and auditor information. Final surveyed acreages are subject to change by the closing of the sale. All final prices will be established by multiplying the per acre price by the new surveyed acreage.

Mineral Rights: The sale will include 100% of the mineral rights, if any, owned by the seller.

**Survey:** The seller will provide a new survey and legal description. The total sales price will be established by multiplying the price per acre established at the auction by the total acreage of the new survey.

Agency: Dye Real Estate and Land Company, and its representatives, are sole agents for the seller.

Disclaimer and Absence of Warranties: All information contained in this brochure and all related materials are subject to the terms and conditions in the purchase agreement. The properties are being sold "AS IS, WHERE IS" with no warranty or representation, either expressed or implied, concerning the property is made by the Seller or Dye Real Estate and Land Company. All sketches and dimensions in this brochure are approximate. Each potential bidder is responsible for conducting his or her own independent inspections, investigations, inquiries, and due diligence concerning the property. The information contained in this brochure is subject to verification by all parties relying on it. No liability for its accuracy, errors, or omissions is assumed by the seller or Dye Real Estate and Land Company.

ANY ANNOUNCEMENTS DAY OF AUCTION TAKE PRECEDENCE OVER PRINTED MATERIAL. THE ABOVE TERMS AND CONDITIONS ARE TO BE AN ADDENDUM TO THE PURCHASE CONTRACT.

Seller: Steven R. and Debbie Williamson

Auctioneer and Real Estate Broker: Devin Dye

Assisting Auctioneers: Mike Reindel and Matthew Bowers

This auction offers buyers a unique opportunity to purchase farmland with buildings in Hardin County. This farm consists of nearly all tillable farmland, with the exception of the house and building site. The ground consists of quality farmland with an NCCPI of 68.5 which is above average for the county. The farmhouse has 3 bedrooms and 2 full baths. The buildings consist of a machine shed, livestock barn, bank barn and hog farrowing house. This farm has been in the family for many years and this is a rare opportunity to purchase a complete farm property.



Parcel Numbers: 051800010000, 051400190000, 051400450000

County: Hardin Township: Buck

**School District: Ridgemont Local** 

**Schools** 

Total Acres: 86.38
Tillable Acres: 80.1

NCCPI: 68.5

Farmland: 84.24 Acres Cropland: 81.67 Acres

**FARM FACTS:** 

Steven & Deborah Williamson

## 17636 Twp. Rd. 265 Kenton, OH 43326







## HOME FACTS:

Style: Farmhouse

Exterior Finish: Vinyl Siding

Roof Type: Metal # of Bedrooms: 3 # of Bathrooms: 2 Square Feet: 2,088

Foundation Type: Block Basement,

Partial Block Crawlspace

(Rebuilt in 1986) Fuel Type: Propane Water Supply: Well

Sewer Type: Septic System

## **HOUSE DIMENSIONS:**

Living Room: 20'5" x 17'
Dining Room: 16' x 16'7"
Kitchen: 12'9" x 23'8"
Bedroom 1: 14'6" x 17'
Bedroom 2: 15'6" x 17'
Bedroom 3: 14'7" x 8'3"

## **OUTBUILDINGS:**

**Outbuilding 1 - West Barn** 

Size: 24' x 74'

Type: Metal Shed

Outbuilding 2 - South Barn "Big Barn"

Size: 90' x 36'

Type: Wood Barn

**Outbuilding 3 - East Barn** 

Size: 52' x 55'

Type: Bank Barn

Floor: Concrete and Wood

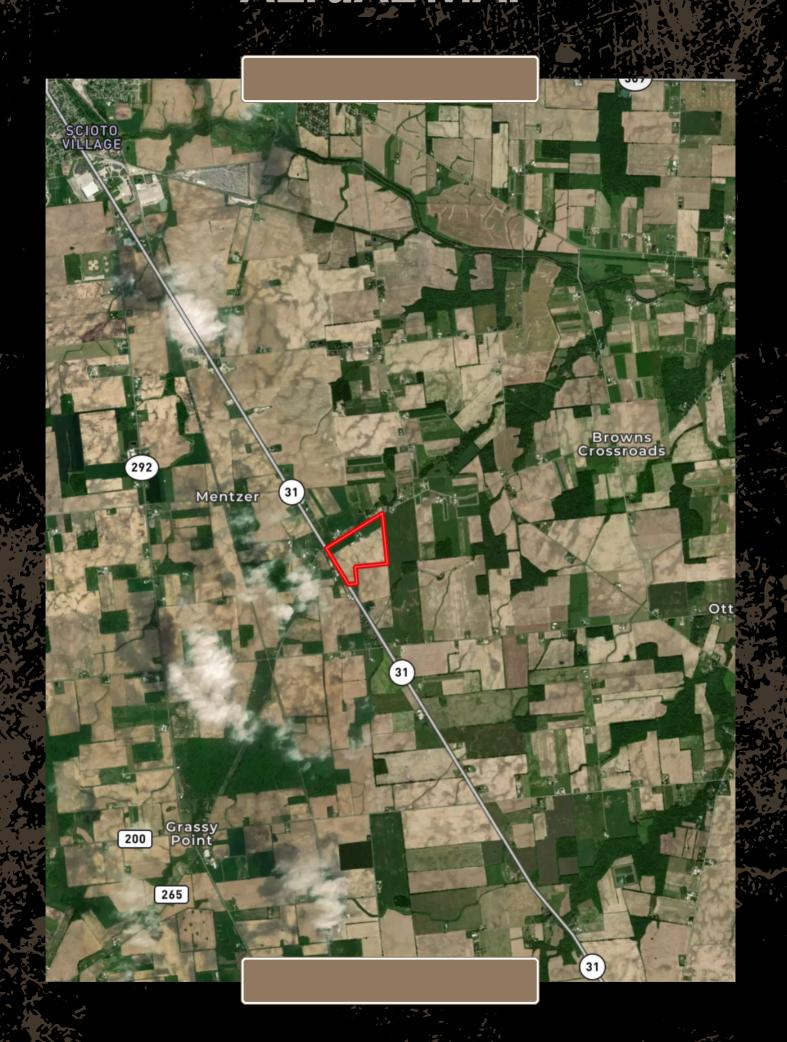
**Outbuilding 4 - Farrowing Barn** 

Size: 34' x 36'

Type: Farrowing Barn

Floor: Concrete

## AERIAL MAP



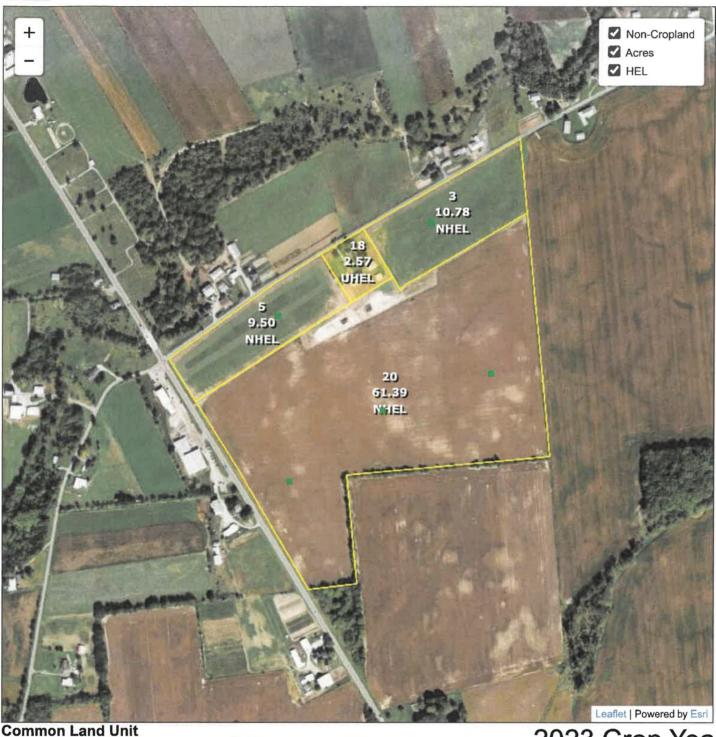
## SOIL MAP & REPORT



SOIL CODE	SOIL DESCRIPTION	ACRES	%	СРІ	NCCPI	CAP
Ble1B1	Blount silt loam, end moraine, 2 to 4 percent slopes	44.49	51.59	0	67	2e
PkA	Pewamo silty clay loam, 0 to 1 percent slopes	21.35	24.76	0	76	2w
Gwe1B1	Glynwood silt loam, end moraine, 2 to 6 percent slopes	10.59	12.28	0	66	2e
Gwe5B2	Glynwood clay loam, end moraine, 2 to 6 percent slopes, eroded	4.95	5.74	0	56	2e
Blg1B1	Blount silt loam, ground moraine, 2 to 4 percent slopes	2.36	2.74	0	67	2e
Ble1A1	Blount silt loam, end moraine, 0 to 2 percent slopes	1.29	1.5	0	69	2w
Gwg1B1	Glynwood silt loam, ground moraine, 2 to 6 percent slopes	1.2	1.39	0	67	2e
TOTALS		86.23( *)	100%	ı	68.5	2.0

## **FSA MAP**

## USDA Hardin County, Ohio



Cropland Non-cropland 2023 Crop Year

Farm 4652 Tract 10493

Restricted Use

Limited Restrictions

Wetland Determination Identifiers

Exempt from Conservation Compliance Provisions

United States Department of Agriculture (USDA) Farm Service Agency (FSA) maps are for FSA Program administration only. This map does not represent a legal survey or reflect actual ownership; rather it depicts the information provided directly from the producer and/or National Agricultural Imagery Program (NAIP) imagery. The producer accepts the data 'as is' and assumes all risks associated with its use. USDA-FSA assumes no responsibility for actual or consequential damage incurred as a result of any user's reliance on this data outside FSA Programs. Wetland identifiers do not represent the size, shape, or specific determination of the area. Refer to your original determination (CPA-026 and attached maps) for exact boundaries and determinations or contact USDA Natural Resources Conservation Service (NRCS).

OHIO

HARDIN

Form: FSA-156EZ

United States Department of Agriculture Farm Service Agency

FARM: 4652

Prepared: 9/5/23 1:41 PM CST

Crop Year: 2023

**Abbreviated 156 Farm Record** 

**Operator Name** 

CRP Contract Number(s)

: None

Recon ID

: None

**Transferred From** 

: None

ARCPLC G/I/F Eligibility

See Page 2 for non-discriminatory Statements.

: Eligible

Farm	Land	Data

Farmland	Cropland	DCP Cropland	WBP	EWP	WRP	GRP	Sugarcane	Farm Status	Number Of Tracts
84.24	81.67	81.67	0.00	0.00	0.00	0.00	0.0	Active	1
State Conservation	Other Conservation	Effective DCP	Cropland	Double	Cropped	CRP	MPL	DCP Ag.Ref. Activity	SOD
0.00	0.00	81.67		0.	00	0.00	0.00	0.00	0.00

#### **Crop Election Choice**

ARC Individual	ARC County	Price Loss Coverage					
None	None	None	1				

#### **DCP Crop Data**

#### NOTES

**Tract Number** 

: 10493

Description

: 10016 Buck E - TR 265 & SR 31 - Hardin

**FSA Physical Location** 

OHIO/HARDIN

**ANSI Physical Location** 

: OHIO/HARDIN

**BIA Unit Range Number** 

**HEL Status** 

: NHEL: No agricultural commodity planted on undetermined fields

**Wetland Status** 

: Tract does not contain a wetland

**WL Violations** 

: None

:

**Owners** 

JUDITH L HEFFERNAN

Other Producers

: None

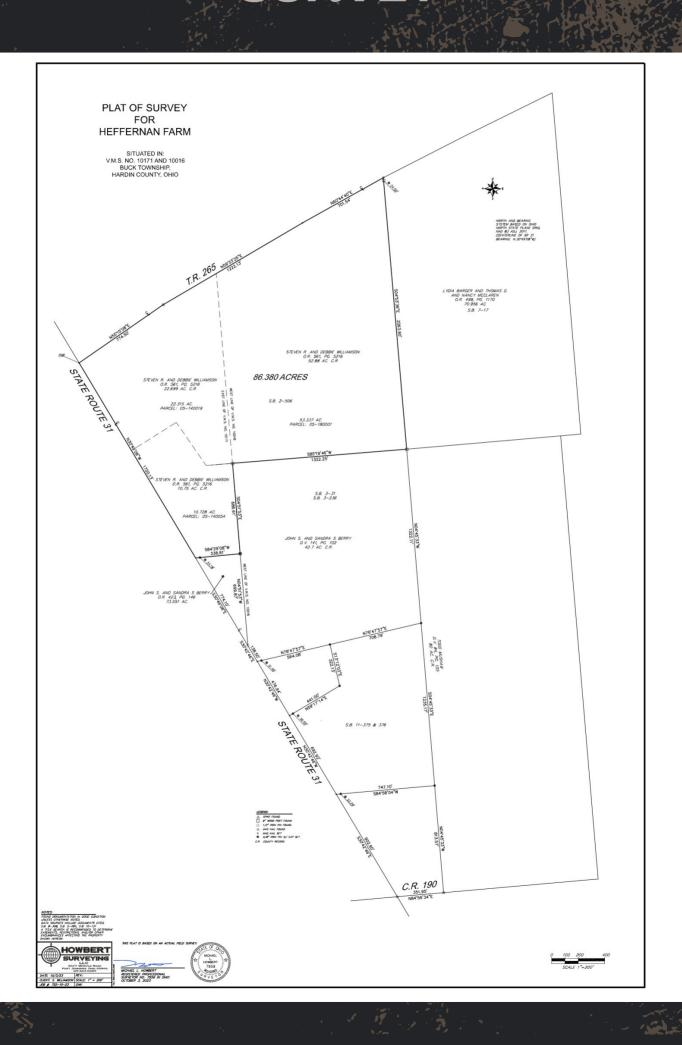
Recon ID

: 39-065-2012-3

#### Tract I and Data

Fract Land Data									
Farm Land	Cropland	DCP Cropland	WBP	EWP	WRP	GRP	Sugarcane		
84.24	81.67	81.67	0.00	0.00	0.00	0.00	0.0		
State Conservation	Other Conservation	Effective DCP Cropland	Double Cropped	CRP	MPL	DCP Ag. Rel Activity	SOD		
0.00	0.00	81.67	0.00	0.00	0.00	0.00	0.00		

## SURVEY





## CONSUMER GUIDE TO AGENCY RELATIONSHIPS

## CONSUMER GUIDE TO AGENCY RELATIONSHIPS

We are pleased you have selected Dye Real Estate & Land Company to help you with your real estate needs. Whether you are selling, buying or leasing real estate, Dye Real Estate & Land Company can provide you with expertise and assistance. Because this may be the largest financial transaction you will enter into, it is important to understand the role of the agents and brokers with whom you are working. Below is some information that explains the various services agents can offer and their options for working with you.

For more information on agency law in Ohio you can also contact the Ohio Division of Real Estate Professional Licensing at (614) 466-4100, or on their website www.com.state.oh.us.

We hope you find this information to be helpful to you as you begin your real estate transaction. When you are ready to enter into a transaction, you will be given an Agency Disclosure Statement that specifically identifies the role of the agents and brokerages. Please ask questions if there is anything you do not understand.

Because it is important that you have this information, Ohio law requires that we ask you to sign below, acknowledging receipt of this Consumer Guide. Doing so will not obligate you to work with our company if you do not choose to do so.

#### REPRESENTING SELLERS

Most sellers of real estate choose to list their home for sale with a real estate brokerage. When they do so, they sign a listing agreement that authorizes the brokerage and the listing agent to represent their interests. As the seller's agent, the brokerage and listing agent must: follow the seller's lawful instructions, be loyal to the seller, promote the seller's best interests, disclose material facts to the seller, maintain confidential information, act with reasonable skill and care and, account for any money they handle in the transaction.

In rare circumstances, a listing broker may also offer "subagency" to other brokerages which would also represent the seller's interests and owe the seller these same duties.

#### REPRESENTING BUYERS

When purchasing real estate, buyers usually choose to work with a real estate agent as well. Often the buyers want to be represented in the transaction. This is referred to as buyer's agency. A brokerage and agent that agree to represent a buyer's interest in a transaction must: follow the buyer's lawful instructions, be loyal to the buyer, promote the buyer's best interests, disclose material facts to the buyer, maintain confidential information and account for any money they handle in the transaction.

#### **DUAL AGENCY**

Occasionally the same agent and brokerage who represents the seller also represents the buyer. This is referred to as dual agency. When a brokerage and its agents become "dual agents," they must maintain a neutral position between the buyer and the seller. They may not advocate the position of one client over the best interests of the other client, or disclose any personal or confidential information to the other party without written consent.

### REPRESENTING BOTH THE BUYER & THE SELLER

On occasion, the buyer and seller will each be represented by two different agents from the same brokerage. In this case the agents may each represent the best interest of their respective clients. Or, depending on company policy, the agents may both act as dual agents and remain neutral in the transaction. When either of the above occurs, the brokerage will be considered a dual agent. As a dual agent the brokerage and its managers will maintain a neutral position and cannot advocate for the position of one client over another. The brokerage will also protect the confidential information of both parties.



## CONSUMER GUIDE TO AGENCY RELATIONSHIPS

## WORKING WITH DYE REAL ESTATE & LAND COMPANY

Dye Real Estate & Land Company does represent both buyers and sellers. When Dye Real Estate & Land Company lists property for sale all agents in the brokerage represent the seller. Likewise when a buyer is represented by a Dye Real Estate & Land Company agent, all of the agents represent that buyer. Therefore, when a buyer represented by a Dye Real Estate & Land agent wishes to purchase property listed by our company, the agent(s) involved act as dual agents. This is true whether one agent is representing both parties or two separate agents are involved.

In the event that both the buyer and seller are represented by Dye Real Estate & Land Company agents these agents and Dye Real Estate & Land Company will act as dual agents but only if both parties agree. As dual agents they will treat both parties honestly, prepare and present offers at the direction of the parties, and help the parties fulfill the terms of any contract. They will not, however, disclose any confidential information that will place one party at an advantage over the other or advocate or negotiate to the detriment of either party.

If dual agency occurs you will be asked to consent to it in writing. If you do not agree to your agent acting as a dual agent, you can seek representation from another brokerage.

As a buyer, you may also choose to represent yourself on properties Dye Real Estate & Land Company has listed. In that instance Dye Real Estate & Land Company will represent the seller and you would represent your own best interests. Because the listing agent has a duty of full disclosure to the seller you should not share any information with the listing agent that you would not want the seller to know.

#### **WORKING WITH OTHER BROKERAGES**

Dye Real Estate & Land Company does offer representation to both buyers and sellers. When Dye Real Estate & Land Company lists property for sale it also cooperates with, and offers compensation to, other brokerages that represent buyers. Dye Real Estate & Land Company does reserve the right, in some instances, to vary the compensation it offers to other brokerages. As a seller, you should understand that just because Dye Real Estate & Land Company shares a fee with a brokerage representing the buyer, it does not mean that you will be represented by that buyer's brokerage. Instead that company will be looking out for the buyer and Dye Real Estate & Land Company will be representing your interests.

When acting as a buyer's agent, Dye Real Estate & Land Company also accepts compensation offered by the listing broker. If the property is not listed with any broker, or the listing broker does not offer compensation, we will attempt to negotiate for a seller-paid fee.

#### **FAIR HOUSING STATEMENT**

It is illegal, pursuant to the Ohio Fair Housing Law, division (H) of Section 4112.02 of the Revised Code and the Federal Fair Housing Law, 42 U.S.C.A. 3601, as amended, to refuse to sell, transfer, assign, rent, lease, sublease or finance housing accommodations, refuse to negotiate for the sale or rental of housing accommodations, or otherwise deny or make unavailable housing accommodations because of race, color, religion, sex, familial status as defined in Section 4112.01 of the Revised Code, ancestry, military status as defined in that section, disability as defined in that section, or national origin or to so discriminate in advertising the sale or rental of housing, in the financing of housing, or in the provision of real estate brokerage services. It is also illegal, for profit, to induce or attempt to induce a person to sell or rent a dwelling by representations regarding the entry into the neighborhood of a person or persons belonging to one

of the protected classes.



## AGENCY DISCLOSURE STATEMENT



The real estate agent who is providing you with this form is required to do so by Ohio law. You will not be bound to pay the agent or the agent's brokerage by merely signing this form. Instead, the purpose of this form is to confirm that you have been advised of the role of the agent(s) in the transaction proposed below. (For purposes of this form, the term "seller" includes a landlord and the term "buyer" includes a tenant.)

Prop	perty Address:	APX 86.38 ACRES HARDIN COUNTY, OHIO				
Buy	ver(s):			TBD		
Sell	er(s):		STEVEN R & D	EBORAH WILLIAN	MSON	
	Į	. TRANSACTION	INVOLVING TWO AGE	NTS IN TWO DIF	FERENT BROKERAG	EES
The	buyer will be re	epresented by	AGENT(S)		, and	AGE .
The	seller will be re	presented by	AGENT(S)		, and	AGE .
		real estate brokerage	ION INVOLVING TWO	AGENTS IN THE	SAME BROKERAGE	
	Agent(s)involved in the	transaction, the princ	cipal broker and managers nation a neutral position in the	will be "dual agents,	work(s) for the buyer a work(s) for the seller. "which is further explain	Unless personally ned on the back of this
	on the back of t confidential inf	his form. As dual agormation. Unless in	ents every "client" of the br will be working for be gents they will maintain a n dicated below, neither the a elationship with either the b	oth the buyer and sel eutral position in the gent(s) nor the brok	ller as "dual agents." Dua e transaction and they wil terage acting as a dual age	l protect all parties' ent in this transaction
Age	ent(s)		SACTION INVOLVING (		ESTATE AGENT OYE REAL ESTATE & LAI	ND COMPANY will
	this form. As dinformation. U	lual agents they will nless indicated below	parties in this transaction in maintain a neutral position w, neither the agent(s) nor t aship with either the buyer	in the transaction ar he brokerage acting	nd they will protect all par as a dual agent in this tra	rties' confidential nsaction has a
Ø			ller or buyer in this tran Any information provided			
			CO	NSENT		
			ships as we enter into this remation regarding dual agen			y in this transaction, I
	BUTENTENANT		DATE	SELLENLANDLOND		DATE

### DUAL AGENCY

Ohio law permits a real estate agent and brokerage to represent both the seller and buyer in a real estate transaction as long as this is disclosed to both parties and they both agree. This is known as dual agency. As a dual agent, a real estate agent and brokerage represent two clients whose interests are, or at times could be, different or adverse. For this reason, the dual agent(s) may not be able to advocate on behalf of the client to the same extent the agent may have if the agent represented only one client.

#### As a dual agent, the agent(s) and brokerage shall:

- Treat both clients honestly;
- Disclose latent (not readily observable) material defects to the purchaser, if known by the agent(s) or brokerage;
- Provide information regarding lenders, inspectors and other professionals, if requested;
- Provide market information available from a property listing service or public records, if requested;
- Prepare and present all offers and counteroffers at the direction of the parties;
- · Assist both parties in completing the steps necessary to fulfill the terms of any contract, if requested.

#### As a dual agent, the agent(s) and brokerage shall not:

- Disclose information that is confidential, or that would have an adverse effect on one party's position in the transaction, unless such disclosure is authorized by the client or required by law;
- Advocate or negotiate on behalf of either the buyer or seller;
- Suggest or recommend specific terms, including price, or disclose the terms or price a buyer is willing to offer or that a seller is willing to accept:
- Engage in conduct that is contrary to the instructions of either party and may not act in a biased manner on behalf of one party.

Compensation: Unless agreed otherwise, the brokerage will be compensated per the agency agreement.

Management Level Licensees: Generally, the principal broker and managers in a brokerage also represent the interests of any buyer or seller represented by an agent affiliated with that brokerage. Therefore, if both buyer and seller are represented by agents in the same brokerage, the principal broker and manager are dual agents. There are two exceptions to this. The first is where the principal broker or manager is personally representing one of the parties. The second is where the principal broker or manager is selling or buying his own real estate. These exceptions only apply if there is another principal broker or manager to supervise the other agent involved in the transaction.

**Responsibilities of the Parties:** The duties of the agent and brokerage in a real estate transaction do not relieve the buyer and seller from the responsibility to protect their own interests. The buyer and seller are advised to carefully read all agreements to assure that they adequately express their understanding of the transaction. The agent and brokerage are qualified to advise on real estate matters. IF LEGAL OR TAX ADVICE IS DESIRED, YOU SHOULD CONSULT THE APPROPRIATE PROFESSIONAL.

**Consent:** By signing on the reverse side, you acknowledge that you have read and understand this form and are giving your voluntary, informed consent to the agency relationship disclosed. If you do not agree to the agent(s) and/or brokerage acting as a dual agent, you are not required to consent to this agreement and you may either request a separate agent in the brokerage to be appointed to represent your interests or you may terminate your agency relationship and obtain representation from another brokerage.

Any questions regarding the role or responsibilities of the brokerage or its agents should be directed to:



Ohio Department of Commerce Division of Real Estate & Professional Licensing 77 S. High Street, 20<sup>th</sup> Floor Columbus, OH 43215-6133 (614) 466-4100



Page 2 of 2 Effective 02/10/19



### **Real Property Purchase Agreement**

1)	This Real Property Purchase Agreement is entered into and made effective at HARDIN COUNTY , Onio, this
	2ND day of NOVEMBER, 20 23, by and between STEVEN R & DEBORAH WILLIAMSON,
	Seller(s) and TBD , Buyer(s).
2)	In exchange for the mutual promises, obligations, and pursuant to the terms contained in this Agreement, Seller agrees to sell and
	Buyer agrees to purchase and pay for the following described real property:  APX 86.38 ACRES HARDIN COUNTY, OHIO
	together with all fixtures, improvements, appurtenant rights, and mineral rights (which are sometimes herein collectively referred to
	as the ("Premises"), subject to all easements, conditions, restrictions of record, and subject to applicable zoning and building regulations.
3)	The Premises shall be conveyed in its present physical condition and has been examined by Buyer prior to signing this Agreement. Buyer is relying solely upon its examination as to the condition, value, character, use, and size of the property and any improvements and fixtures, if any, located on the Premises.
4)	The purchase price to be paid to Seller by Buyer for the Premises shall be \$ TBD . Upon the signing of this Agreement by Buyer, an earnest money deposit of \$ 10% shall be deposited with Dye Real Estate and Land Company LLC, to be administered as set forth in this Agreement. The balance of the purchase shall be paid at closing.
5)	Closing shall be held on or before the <b>18TH</b> day of <b>DECEMBER</b> , 20 <b>23</b> . Possession of the Premises shall be given at closing or on the following possession date: <b>AFTER THE 2023 CROP HARVEST BUT NO LATER THAN 12/31/23</b> .
6)	Marketable title to the Premises shall be conveyed to Buyer by transferable and recordable General Warranty Deed, with release of dower if applicable, title to the Premises shall be free, clear, and unencumbered.
7)	If prior to closing, under the standards of the Ohio Marketable Title Act, evidence of title reveals that title to all or part of the Premises is unmarketable, or subject to defect, lien, or encumbrance, (the "Defects") then Buyer shall immediately notify Seller, in writing, of the Defects. Seller shall then have 90 days to remedy the Defects (the "Cure Period"). If the Seller fails to remedy or remove the Defects, or is unable to do so within the Cure Period, then Buyer's sole remedies shall be to elect either: (i) waive the Defects and accept such title to the Premises as Seller is able to convey; or (ii) terminate this Agreement and have its earnest money returned. Buyer shall so elect by delivering a written notice to Seller within 3 days after the expiration of the Cure Period. If Purchaser terminates this Agreement as provided in clause (ii), both Purchaser and Seller shall be released from all obligations under this Agreement, and the deposit shall be returned to the Purchaser.
8)	Seller shall pay the following costs and expenses associated with the Seller's sale of the Premises:  a) The costs of preparing, executing, and acknowledging any deeds or other instruments necessary to convey title to Buyer.  b) Any conveyance fee/tax charged by the county auditor.  c) Seller's attorney's fees.  d) Other:
9)	<ul> <li>Buyer shall pay the following costs and expenses associated with the Buyer's purchase of the Premises:</li> <li>a) The cost to record the deed conveying title to Buyer.</li> <li>b) The cost of preparing, executing, and acknowledging any promissory note or any instrument securing any debt of Buyer relating to Buyer's financing or the purchase of the Premises, or other expenses related to requirements of Buyer's lender.</li> <li>c) Any transfer fee charged by the county Auditor.</li> <li>d) The full cost of any title examination, title insurance commitment, title insurance policy, certificate of title or any other evidence of title required by Buyer or Buyer's lender.</li> <li>e) The closing fee charged by the closing/escrow agent or title company for conducting the closing.</li> <li>f) Buyer's attorney's fees.</li> <li>g) Other:</li></ul>

10)Any other costs not specifically allocated in this Agreement shall be allocated according to the local customs of the county in which the Premises (or a majority thereof) is located.

- 11)Either party may conduct a tax deferred (1031) exchange in connection with the sale or purchase of the Premises and the parties hereby agree to cooperate with any reasonable request of the other party with regard to any such exchange, and to timely sign and return and any and all documents as may be requested by the other party, their legal counsel or a qualified intermediary. They party conducting the tax deferred exchange shall bear all costs associate with their own tax deferred exchange.
- 12)All taxes and assessments shall be prorated to date of closing. In prorating taxes and assessments, the most current available tax information shall be used. Any applicable CAUV tax recoupment shall be paid by <a href="https://buyer.if.created.by.buyer">huyer if created by buyer</a>. All utility costs shall be prorated to the date of closing or the date of possession, whichever is later.

13) Buyer may obtain and pay for a new survey of the Premises at Buyer's option. Seller shall provide and pay for a new survey of the Premises at Buyer's option.	vey of
Premises, if either (i) a new survey is required by a governmental authority to transfer title to Buyer; or (ii) a governmental authority to transfer title to Buyer; or (ii) a governmental authority to transfer title to Buyer; or (ii) a governmental authority to transfer title to Buyer; or (ii) a governmental authority to transfer title to Buyer; or (ii) a governmental authority to transfer title to Buyer; or (ii) a governmental authority to transfer title to Buyer; or (iii) a governmental a	hority
has indicated that a new survey will be required for the next transfer after Seller's transfer to Buyer. If a new survey is obtained	ed and
the surveyed acreage is more or less than ANY acres, then the purchase price shall be adjusted by \$ TBD pe	r acre.
14)The Premises (is / is not) subject to an agricultural lease for the 2024 crop year. The current lease term ends: 12/31/2	
	.023 .
Written notice of termination of the lease (has / has not) been timely provided to the lease tenant.	
15)Seller has advised the Buyer that the Premises (is / is not) currently subject to a USDA Conservation Reserve Program	
15) Seller has advised the Buyer that the Premises (is 7 is not) currently subject to a USDA Conservation Reserve Program	(CRP)
contract, or other state or federal contract affecting the continued use or management of the Premises. Buyer acknowledg	es the
existence of the state or federal contract relative to the use or management of the Premises, and by initialing within the	is box
() agrees to accept any future contract payment, and to adhere to the terms of the contract for the remainder	of the
contract term and to indemnify and save harmless, Seller, from any liability for breach of the contract.	

#### 16)Other Terms:

#### TERMS AND CONDITIONS TO BE MADE AN ADDENDUM TO THIS CONTRACT.

- 17)In the event that any of the improvements on the Premises should be destroyed or damaged by fire or other casualty before closing, then Buyer shall have the option to either (i) accept the proceeds of any insurance policy payable as a result of such damage or destruction; or (ii) terminate this Agreement and Buyer's earnest money will be returned.
- 18)Buyer has deposited with Broker the earnest money sum specified above, which shall be returned to Buyer, upon Buyer's request, if this Agreement is not executed/accepted by Seller. Upon execution of this Agreement by both parties, Broker shall deposit the earnest money into Broker's trust account, to be disbursed as follows: (i) to be applied on behalf of Buyer toward the purchase price at closing, or returned to Buyer at or after closing where the closing is otherwise fully funded; or (ii) if Seller fails or refuses to perform, or any contingency is not satisfied or waived, the deposit shall be returned to Buyer; or (iii) if Purchaser fails or refuses to perform, the deposit shall be distributed to Seller. The distribution or receipt of the earnest money as set forth herein shall not in any way limit any claims or defenses of Seller, Buyer, or Broker, relative to breach of contract, damages, specific performance, or any other claim or defense arising under this Agreement. In the event of failure or refusal to perform by Seller or Buyer under (ii) or (iii) in this section, the earnest money will only be distributed by Broker with written authorization signed by Seller and Buyer or by order of a court having jurisdiction over the matters contained in this Agreement.

Seller's written authorization for return of Buyer's earnest money is not be required if Buyer terminates this agreement due to Buyer's termination of this Agreement resulting from Seller's failure to cure title Defects as set forth in Section 7.

- 19)Buyer's obligations under this Agreement (are / are not) contingent upon Buyer obtaining approved financing to purchase the Premises from a lender of Buyer's choosing, upon terms acceptable to Buyer in Buyer's sole discretion.
- 20) The parties to this Agreement acknowledge that they have been provided with and signed an Agency Disclosure Statement in connection with this Agreement.
- 21) This Agreement shall inure to the benefit of and be binding upon the heirs, executors, administrators, personal representatives, legatees, devisees of the parties. The duties and obligations of the parties under this Agreement shall survive the closing.
- 22) This Agreement may be executed in counterparts, and any facsimile, email, or electronic duplication of the executed agreement shall be sufficient for any purposes of any party hereto.
- 23) This Agreement includes the entire agreement and contains all the terms and conditions agreed upon between or among the parties and no outside conditions, representations, warranties, or agreements have been made or relied upon relative to the sale or purchase of the Premises.

any liability r	ereto agree to indemnify and save harmless, Dye Real resulting from any false statements or misrepresentater this Agreement.		
and or termin	nent is first signed by one party, submitted as an offer tate, if not accepted by the other party on NOV are, and any earnest money deposited with an offer that	/EMBER 9, 2023 , at 11:59 o'cloc	
Signed and acce	pted by the undersigned Buyer(s) after having first	st read and understood the terms of this Ag	reement.
	<u>Print</u>	Sign	<u>Date</u>
BUYER:			
BUYER:			
ADDRESS:			
PHONE:			
Signed and acce	epted by the undersigned Seller(s) after having firs	t read and understood the terms of this Ag	reement.
	<u>Print</u>	<u>Sign</u>	<u>Date</u>
SELLER:			
SELLER:			
ADDRESS:			
PHONE:			
	Earnest Mone	y Receipt	
	ade payable to DYE REAL ESTATE & LAND COM	, in the form of ( cash ( cashier's check PANY, as earnest money, to be administered	( personal check ed in accordance
	<u>Print</u>	<u>Sign</u>	<u>Date</u>
AGENT:			
BROKERAGE:	DYE REAL ESTATE & LAND COMPANY		
ADDRESS:	2045 HEATHER DR, LIMA, OHIO 45804		
PHONE:	419-516-4106 OFFICE 419-303-5891 CELL		

### CHECK OUT ALL OF OUR UPCOMING AUCTIONS:









### **DEFIANCE COUNTY**

95.991 Acre Auction November 6th at 6:00pm Defiance UAW Hall

### **PUTNAM COUNTY**

144 Acre Auction November 20th at 6:00pm Continental American Legion Post 541

### **HENRY COUNTY**

80 Acre Auction November 21st at 6:00pm American Legion Post 300

### **HANCOCK COUNTY**

70 Acre Auction December 4th at 6:00pm Old Mill Stream Centre

**Annual Equipment Auction** 

Interested in consigning an item in our annual equipment sale? Give us a call today and see how we can help you!

419-516-4106



LOCATION:
Auglaize Fairgrounds
DATE:
December 16th
10:00am



FOR MORE INFO ON THESE UPCOMING AUCTIONS GO TO WWW.DYEREALESTATE.COM



## **AUCTION NOTES**

descendente de la companya de la co
added glan emilwonin ar monoch and an anomalage (glan per commensus and assess an anomala
ki digi Thianda eti kentha Samma sekeli in sunan arta raspi stori, sunan mentaaci dasa
neg sesensiat intervalançõe enterna en sensiona se rescribir a enterna de se de se de se de se de se de se de s



# DYE REAL ESTATE & LAND COMPANY

## Thank you for attending our 86 acre land auction!

## DYEREAL ESTATE SLAND TEAM



**DEVIN DYE** 419-303-5891





MATT BOWERS DON COCHRAN 567-204-7462 419-934-0651



**MIKE REINDEL** 

Special thanks goes out to the sellers -Thank you for entrusting us with the sale of your farm!



"All things Agriculture" LIMA. OH 45804 WW.DYEREALESTATE.COM

